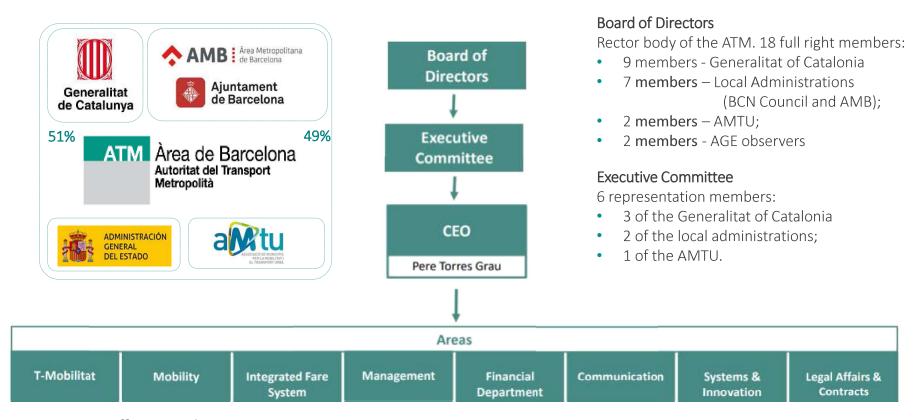




# Digitalised light rail infrastructure in one of the world's smartest cities

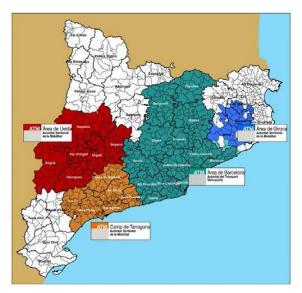
Rail Live 2019

6<sup>th</sup> March 2019



Staff: 36 people Budget 2018: 1.433 M€

# 2. ATM's territorial and operational scope



Catalonia

947 municipalities7,6 M inhabitants





Integrated Fare System Area




Planning Area (SIMMB)


311 municipalities 5,5 M inhabitants

346 municipalities 5,7 M inhabitants

## 3. ATM's main tasks







## 4. Tram network

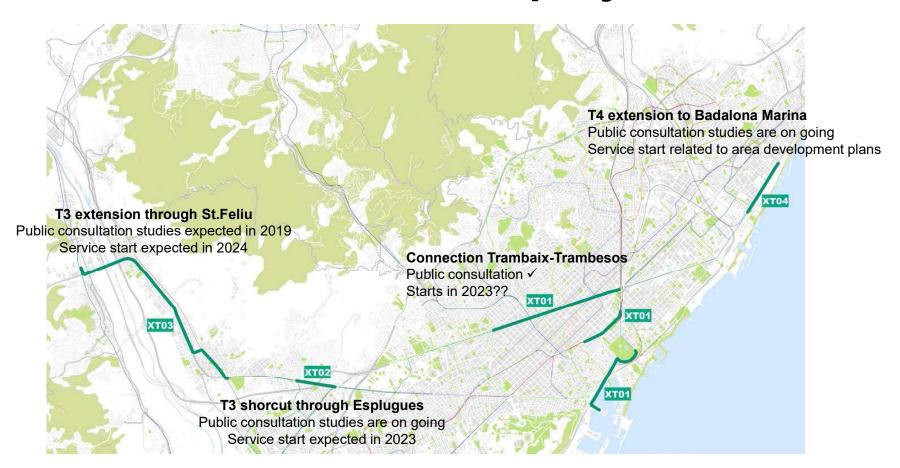


T1 – T2 – T3 [TRAMBAIX]
23
8,10
17,69 km/h
1.510.306
29
19.059.687

2018
N. TRAMS
SATISFACTION
COMERCIAL SPEED
KM/YEAR
STOPS
RIDERSHIP

T4 – T5 – T6 [TRAMBESOS]
18
8,07
17,76 km/h
1.076.168
27
10.026.574

## 4. Tram network. Extension projects



## 5. A unified tram network. Alternatives



## 5. A unified tram network. CBA & MCA

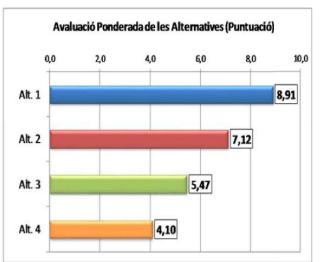
	Alt. 1	Alt. 2	Alt. 3	Alt. 4
Social-Cost Benefit Analysis	Tram Diagonal – Surface	Tram Diagonal – short tunnel	Tram Urgell- Provença- Diagonal	Electric bus
Net Present Value (NVP) with discount rate 3% (M€)	158,5	15,8	-180,9	-91,1
Payback	12 years (2033)	30 years (2051)	Too long	Too long
Incomes/Cost ratio	1,42	1,07	0,63	0,31

Alt. 1

#### **Multicriteria Analysis**

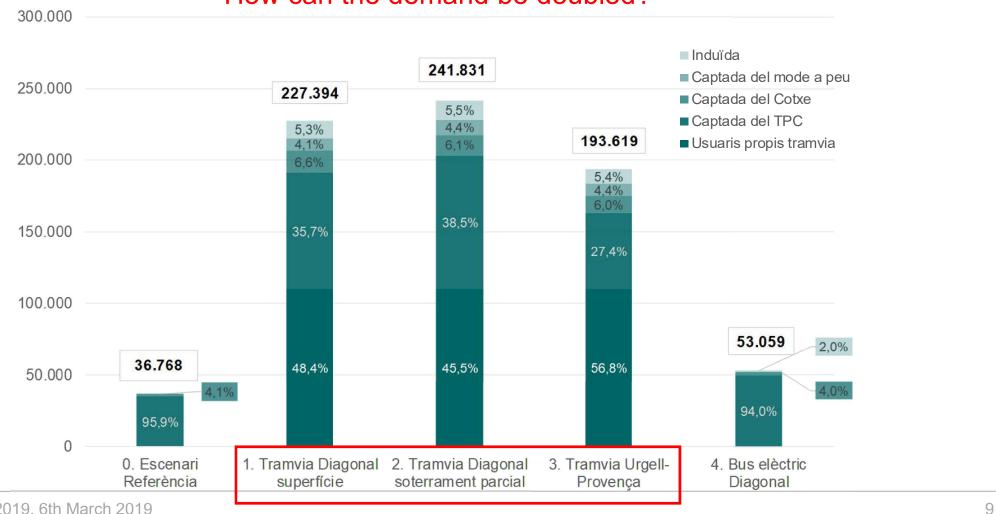
	Objectiu	Pes	Alt. 1	Alt. 2	Alt. 3	Alt. 4
1	Maximitzar la demanda servida	15%	1,41	1,50	1,04	0,13
2	Millorar el Sistema de Transport Públic (connectivitat, accessibilitat, eficiència d'explotació)	15%	1,33	1,25	1,50	0,97
3	Minimitzar l'impacte ambiental i les externalitats (Fase de construcció i explotació)	15%	1,20	0,97	1,05	1,10
4	Maximitzar la Rendibilitat i la eficiència Econòmica	35%	3,50	2,20	0,70	0,35
5	Maximitzar la compatibilitat del projecte en el teixit urbà existent i afavorir la inserció urbana (Fase de construcció i explotació)	15%	1,27	0,71	0,95	1,45
6	Maximitzar l'impacte macroeconòmic sobre la economia Catalana	5%	0,21	0,50	0,23	0,10
	Puntuació	ı	8,91	7,12	5,47	4,10

Alternativa millor



# 5. A unified tram network. Ridership

How can the demand be doubled?

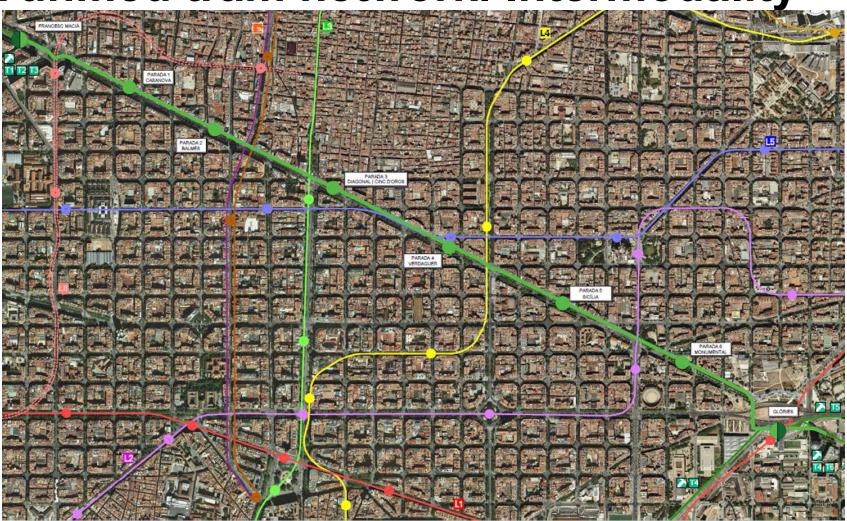


### 5. A unified tram network. PT offer

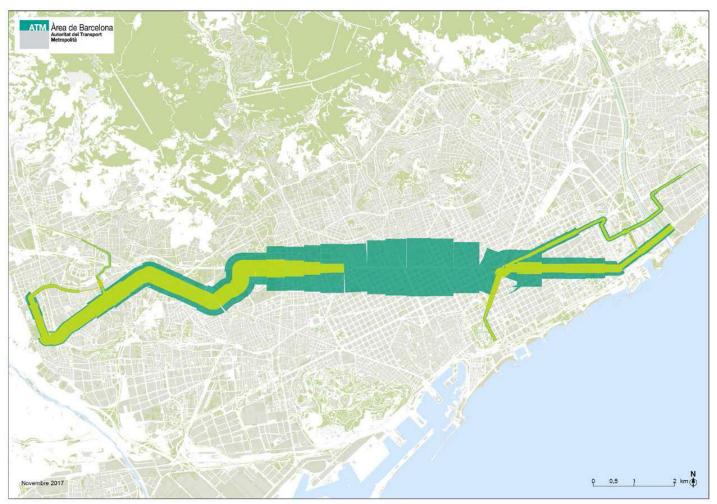


- No means of transport with medium-high capacity
- Bus bunching
- Commercial speed 9 km/h

5. A unified tram network. Intermodality



# 5. A unified tram network. Connectivity



## 5. A unified tram network. Traffic restriction



# 6. Strategy for Digitalisation of Mobility

#### Administration response to society's global digitalisation

Administration must lead to guarantee this process and its benefits to whole society

#### 3 strategic topics:

- 1. Ensure quality of connexions
- 2. Cybersecurity
- 3. Training

#### Framework:

Catalan Digital Agenda 2020 SmartCAT strategy National agreement for a digital society

# 6. Strategy for Digitalisation of Mobility

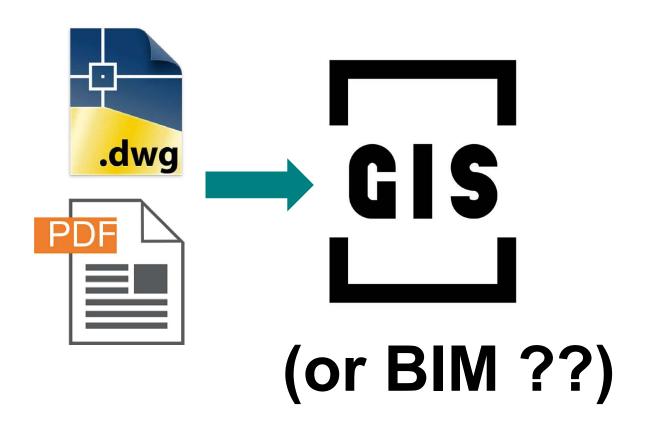
#### **Objectives**

- 1. Benchmarking of International best practices
- 2. Reflection about best strategic lines and measures for digitalisation
- 3. Evaluation and prioritisation of measures depending on cost benefit criteria or weaknesses of digitalisation
- 4. Define the role of transport authority in each measure and tools for implement them
- 5. Develop the Roadmap for digitalisation of mobility in Catalunya
- 6. Monitorisation of undertaken measures

# 7. Digitalisation as a duty

- 1. Directive 2014/24/EU on public procurement (art 22.4)
  - 4. For public works contracts and design contests, Member States may require the use of specific electronic tools, such as of building information electronic modelling tools or similar. In such cases the contracting authorities shall offer alternative means of access, as provided for in paragraph 5, until such time as those tools become generally available within the meaning of the second sentence of the first subparagraph of paragraph 1.
- 2. Spanish law 9/2017 on public sector contracts has adopted art. 22.4 UE Directive
- 3. Agreement of Catalan Government on 12<sup>th</sup> December 2018 obligates in a term of 6 months all public works contracts over 5,5 M€ (including their preliminary studies) to ask for implementation of BIM for the whole life cycle of the project.

## 8. Digitalisation of tram infrastructure



## 8. Digitalisation of tram infrastructure

#### **Steps**


- 1. Definition of the Data Model
- 2. Processing As-Built CAD files
- 3. Data acquisition on site (3D map with Lidar, Google street view, photos)
- 4. Upload checked data into Data Base
- 5. Define symbology
- 6. Acceptance

## 8. Digitalisation of tram infrastructure

#### **Objectives**

- ✓ DEFINITION OF A DATA MODEL will allow us to upgrade tram infrastructure with new extensions or modifications
- ✓ Ensure last updates in infrastructure are registered for sharing, e.g, with third parties working in tramway domain.
- ✓ Make public consultation procedure more transparent and participative.
- ✓ Follow up of concession contracts will be easier from backoffice.
- ✓ Useful tool to maintenance purposes (first step to move for condition-based maintenance







## Digitalised light rail infrastructure in one of the world's smartest cities

Bilbao, 6th March 2019

Eduard Cabrera Delgado

Head of Infrastructures Management Service
ecabrera@atm.cat

Muntaner 315-321, Barcelona 08021 +34 933 620 020 – atm.cat – @ATMbcn

